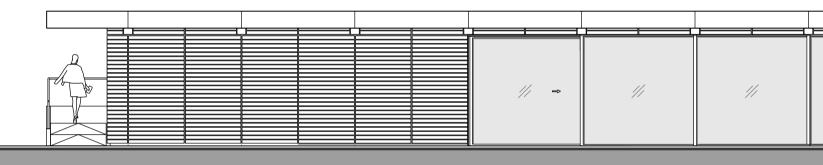
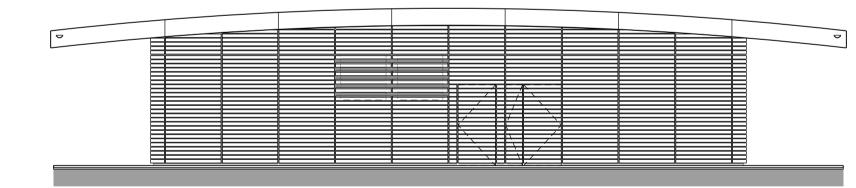


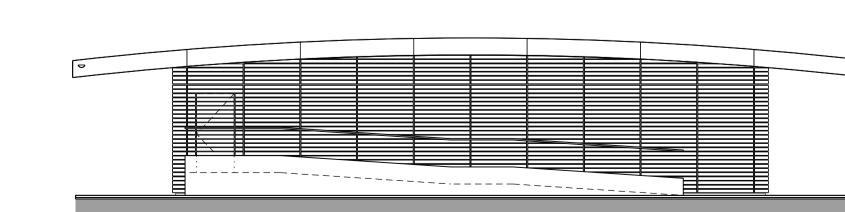
01 West Elevation  $\frac{1}{1:100}$ 



## 02 East Elevation



## 03 North Elevation



## 04 South Elevation $\frac{1}{1:100}$

j	i		i		í						
	ĺ										
			1	it				<b>m</b> , m			
<u>г ′ //. m<mark>'</mark>ш ′</u>			1	il		ш ′ //. ш		ш ′ //. ш			
			li l	í			1				
			ii	i							
	1	,					 		u		

 ~ //	// →	//	

1:100

0 2m 3m

	General Notes	s s are in millimetre	es unless			
	stated otherwise. 2. Levels are in metres AOD unless					
	3. Dimensior	erwise.				
	Do not sca	ale off drawing.	00			
_	site before	proceeding.				
		ancies to be notifi o Make Limited.	eu			
_						
-		For CRtBO		JP		
		For Information Reason For Issue		JP Chk		
		RAWING STATUS				
	mal					
	32 Cleveland 3 London, W1T	4JY				
	tel +44 (0) 20 7636 5151 info@makearchitects.com					
	www.makearc					
_		ne New Cherhill Village ⊦ teering Group,				
	Cherhill, Wiltshire					
	Keyplan					
	04			Ì		
			N			
	Project Cherhill Village Hall					
	Drawing Title					
	General Arrangement Sections					
	Scale 1:100	Paper Size @A1	Date 03.02	.17		
4m 5m 10m	Project No.	Draw No.	Re	v No.		
	1180	A2251	0	1		